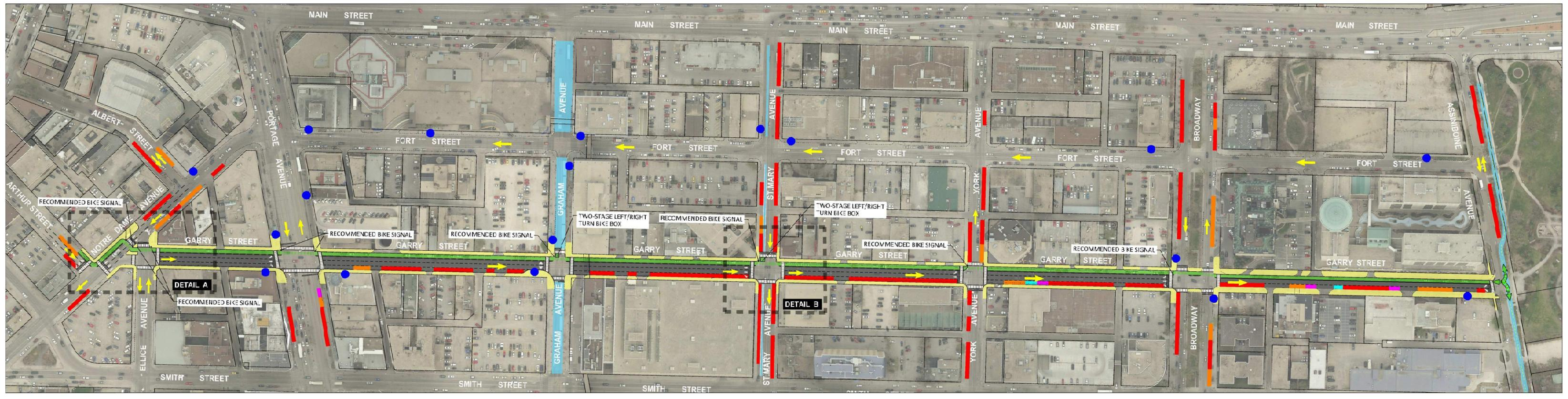
OPTION 1 TWO-WAY PROTECTED BIKE LANE ON LEFT SIDE OF GARRY STREET ONLY



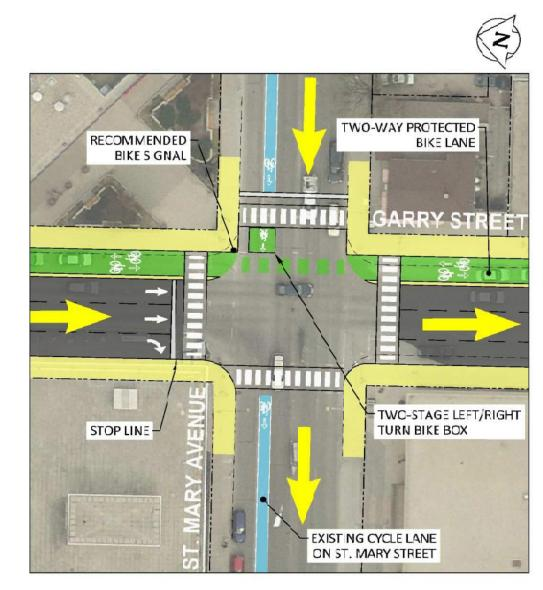


DETAIL A - ARTHUR STREET CONNECTION

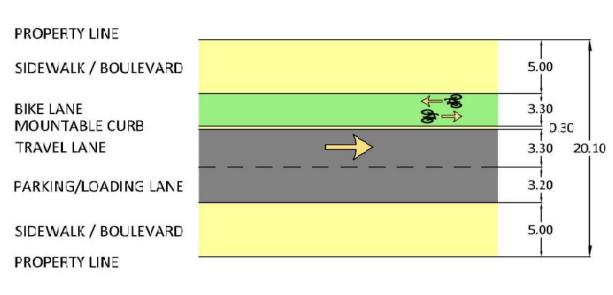
PROPERTY LINE		
SIDEWALK		2.90
BIKE LANE RAISED CURB	\$\$ \$} }	3.30
TRAVEL LANE	\rightarrow	3.50
TRAVEL LANE		3.30
PARKING/LOADING LANE		3.30
SIDEWALK PROPERTY LINE		2.90

GARRY STREET NORTH OF BROADWAY NTS

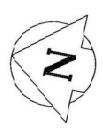
20.10



DETAIL B - GARRY STREET AT ST. MARY AVENUE



GARRY STREET SOUTH OF BROADWAY NTS



LEGEND:

PROPOSED SIDEWALK AND BOULEVARD PROPOSED BIKE LANE PROPOSED TRAVEL LANE PROPOSED PARKING PROPOSED ACCESSIBLE PARKING PROPOSED LOADING PROPOSED ACCESSIBLE LOADING PROPOSED CONNECTION EXISTING BIKE FACILITY **EXISTING BUS STOP**

